Carson Valley Conservation District

Est. 1937

District Priorities

- Channel Clearing, Snagging and Maintenance
- River Restoration
- Bioengineering
- Education Outreach
- NDOT Stormwater, Erosion Mitigation from rightaway
- Floodplain Rehabilitation
- Noxious Weed Treatment
- Assisting Agriculture
- Assisting NRCS with programs



Channel Clearing, Snagging and Maintenance HWY 88 Bridge

- Removed 8,136 Cubic Yards of flood debris
- Manually cut, burned and removed 2 large woody debris piles





Chanel Clearing and Snagging Lutheran Bridge

- Removed 8,448 Cubic Yards of flood debris
- Manually cut, burned and removed 18 large woody debris piles









Channel Clearing, Snagging & Maintenance Cradelbaugh Slough

- Removed 2,250 Cubic Yards of sediment
- Manually cut and chipped 8 tons of dead willows and trees
- Reseeded 1 acre of disturbed ground
- Installed filtration waddles near mouth of River





Education Outreach

- Work with River Wranglers on annual Carson River workdays
- Assist NRCS with Ag in the classroom
- Present to Douglas County Commissioners
- Present to Douglas County Planning Commission
- Work with Douglas High School FFA
- Establishing a paid student intern position DHS











Carson River Workdays



River Restoration & Bioengineering

- Avg bank height 18 feet
- Banks are vertical and continuing to erode
- Project length 600 feet



Cradelbaugh River Bank Project

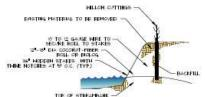
- Landowner lost additional 25 feet of bank last year
- Still waiting on Corp. permit
- Project length extended 50 feet
- Landowner fence hanging over Carson River

TOE ZONE OUTTINGS FOR REVEGETATION, BRUSH TRENCH, AND FIDERSCHINES TO BE SUPPLIED BY ON-SITE OR ADJACENT VEGETATION SOURCES AS AVAILABLE.

2. RESEED HIX TO BE NATIVE SPECIES TO ACCOMMODATE. SLOPE REVITALIZATION ACTIVITIES TO COMMENCE AT OR BELOW AVERAGE WATER LEVEL CONSIST OF WILLOW CUTTINGS WITH NATIVE SOIL TOPORESSING NATIVE SEED/SHRUB MIX NATIVE TREES BRUSH TRENCH GRAZING AND THE INDIVIDUAL ENVIRONMENTAL CONDITIONS OF EACH BENCH LOCATION. AND REINFORCED NATIVE RIVER ROCK TOE (TO SCOUR DEPTH) STABILIZE BENCH WITH NATIVE SHRUB CUTTINGS (I.E. WILLOW) RELOCATED SEASONAL OVERFLOW STOCK FENCE 3. NATIVE WILLOW CUTTINGS AND COCCNUT FIBER FABRIC FIBERSCHINES AT TOP OF EACH SLOPE. CVERALL SLOPE TO BE 31 TO NATURAL GRADE. ACTUAL SLOPE OF EACH SPECIFIC FEATURE TO VERY. SWALE (WIDTH VARIES) EXISTING GRADE TO COMMENCE ABOVE AVERAGE WATER LEVEL BENCH WITH OVERFICIAL CHANNEL STABILIZE BENCH WITH NATIVE SEED/SHRUB MIX SEDIFE OF EACH STEATH FACINET IO VERT.

REINFORCE SLOPE HITH ROCK ARMOR, STREAM BARBS,
OR GEO-TECH FABRIC ONLY AS NECESSARY TO STABILIZE
SLOPE FOR REVESICATION BETABLISHMENT.

REINFORCEMENT TO BE VISUALLY BUFFERED WITH COCONUT FABRIC (AS NECESSARY) OVER BANK FIBERSCHINES VEGETATION. VEGETATION,
NATIVE ROCK REVETHENT TO REINFORCE SLOPE TO
ASSIST VEGETATION ESTABLISHMENT.
B. HARVEST FILL MATERIAL RICH EXISTING SAND BAR.
PROPOSED FILL STORAGE TO BE STORED ON SITE UPON
DOUGLAS COUNTY APPROVAL. TO EXISTING GRADE
 STABILIZE BENCH HITH NATIVE TREE/SEED/SHRUB MIX EXPOSED NATIVE BOULDER SEASONAL OVERFLOW SWALE EXISTING (WIDTH VARIES) - EXISTING GRADE (APPROX) VERTICAL BRUSH TRENCH AT TOP OF SLOPE BANK PROPOSED FILL MATERIAL TO BE PROVIDED BY ADJACENT SOURCE. PROPOSED EXISTING SAND BAR GRADE (APPROX) **WILLOW CUTTINGS** PROPOSED SAND BAR REINFORCED NATIVE RIVER ROCK TOE LEGEND OR TOE TRENCH (OPTIONAL) Z cur AVERAGE SSS FILL MATER LEVEL - EXISTING GRADE ---- PROPOSED GRADE FILL MATERIAL SOURCE (WIDTH VARIES) TOE ZONE MID-BANK ZONE OVER BANK ZONE (WIDTH VARIES) (WIDTH VARIES) (WIDTH VARIES) -CARSON RIVER (EXISTING LOCATION)--CARSON RIVER (PROPOSED LOCATION)--IMPROVED AREA-TYPICAL SLOPE REVITALIZATION CROSSECTION NOT TO SCALE

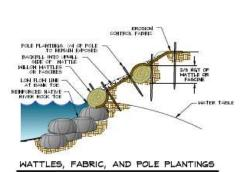


- HITTER STORE TO BE HARVEST FROM LOCAL SOURCE AS AVAILABLE

 CLEANT DEFACT HALLON CUTTING INTERNAL FYROT DESTING SECOND AT THE
 EARLY ROSE FROM'S SIRE AND TERMINAL FYROTE DESTING SECOND AT THE
 COCASE TO FETCHMEN HILLON BASE FRESHERS AND PROTECT. BASE IN PLACE
 FRESHERS AND PROTECTION OF THE CONTINUES.

 HOSTOLING CONTINUES FOR SAY DAYS, BIFFOR ROSES BEINN TO EMPIRE FROM
 CUTTING.

FIBERSCHINES WITH WILLOW CUTTINGS DETAIL

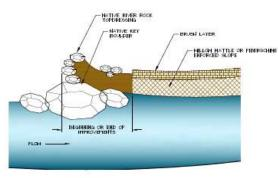


HARVESTED NATIVE WILLOW CUTTING BUNDLE OVERLAP CUTTINGS 1/2 LINGTH OF BUNDLE 8 -12

NOTES HALLON CONTINGS TO BE HARVEST FROM LOCAL SOURCE SO AVAILABLE MILLON CONTINGS TO BE HARVEST FROM FROM THE CONTINGS OF THE PROPERTY AND TH

WILLOW WATTLES DETAIL

HOT TO SCALE



ENDPOINT PROTECTION

EXISTING MATERIAL TO BE REMOVED. MELCH CATTING HITHIN AND BEHING FIBERSONINE IS TO IZ GAUGE HIRE TO SECURE WOLL TO STAKES 12"-16" DIA COCONUT-PIORR BOLL OR BIOLOG THINE HOTCHES AT 8' O.C. (TYP) - KEY FIBER ROLL INTO BANK TOO OF STREAMBANK

HOTES:

MILOR COTTING TO BE HARVEST FROM LOCAL COURCE AS AVAILABLE. AT THE
CLERATE DETACH HILLOW COTTING PATEBUR. THEN BOTH NO GROWN AT THE
CLERATE DETACH HILLOW COTTING PATEBUR. THEN BOTH NO GROWN AT THE
CLERATE DETACH HILLOW LOOP FROM THE PATEBUR. BOTH IN COMMON AT THE
COURSE TO REPARABLE MILLOW BORF PREDEREY AND PROTIECT BOSE IN FRACE
PROTICE THEY ARE THE PATEBUR. THEN THEN BOTH THE PATEBUR. BOSE IN FRACE
BOSK HILLOW COTTINGS FOR 6-7 DATS, DEFORE ROOTS BEAM TO ETERGE PROTI

FIBERSCHINES WITH WILLOW CUTTINGS DETAIL



NOT TO SCALE



Bioengineering

- Willow poles
- Willow bundles
- Willow mattress
- Willow fascines
- Juniper tree revetments
- COIR fabric
- Reseeding






Noxious Weeds & Floodplain Rehabilitation

- Reseed all treated areas
- Reseed all disturbed areas
- Incorporate pollinators where feasible
- Continue to treat noxious weeds





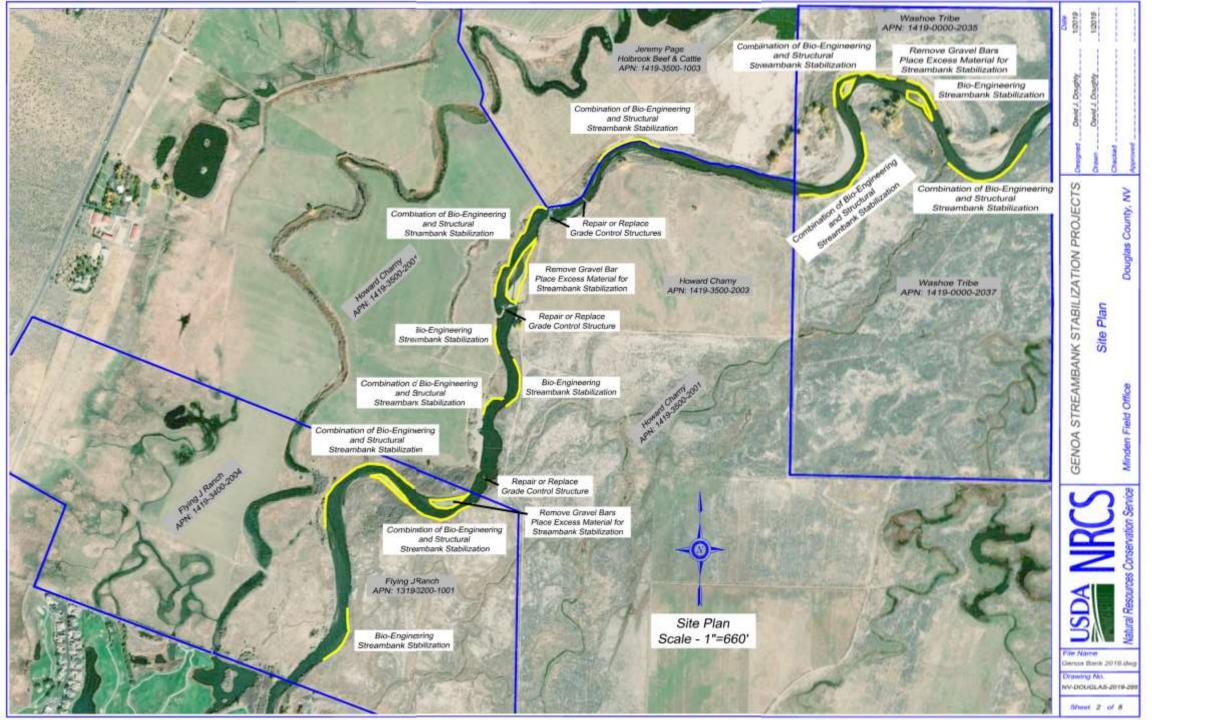
- ¾ of a mile river highly unstable and eroding
- Impacts to local producers ability to get irrigation water


Future Projects Phase 1



Phase 1 River Restoration

- Area is ¾ of a mile long
- Avg bank height 9 feet
- No desirable vegetation on the banks
- Noxious weeds present
- Impacts from historic channel straightening






Operational Issues

- Limited or inconsistent funding
- Very slow turnaround on requests for permits
- Additional regulatory permit requirements
- Bids exceeding engineering estimates
- Funding opportunities occur at different times during the year

Projects Partners

- Carson Water Subconservancy District
- Douglas County
- Nevada Division of Water Resources
- Carson Truckee Water Conservancy District
- Nevada Department of Wildlife
- United States Fish and Wildlife Service
- Nevada Division of Environmental Protection
- CVCD Landowners



Questions??????