Carson River
Watershed
Floodplain
Management Plan
2018

**Deborah Neddenriep,** Water Resource Specialist 2, CFM

Ed James, General Manager


Carson Water Subconservancy District

October 17, 2018





Douglas County, Nevada, 2014 Woodfords
Area of Alpine
County,
California





Dayton
Valley in
Lyon
County,
Nevada,
2006



Churchill County, Nevada, 1907 & 2017



Storey County, Nevada



Carson City, Nevada, 1997






2004 – Carson River Coalition Flood Conference

2005 - CWSD & FEMA enter into Cooperating Technical Partners (CTP) Agreement

**Carson River Watershed** The 2008 Plan and 2013 Update were formally adopted by all 5 counties along the Carson River: Alpine County, California








## STRATEGIES TO MITIGATE FLOOD HAZARDS:

- Protect Natural Floodplain
   Function and Values
- 2. Set Higher Regulatory Standards
- 3. Collect Flood Data Information and Maintenance
- 4. Balance Channel Migration and Bank Erosion Monitoring
- 5. Increase Floodplain and Flood Hazard Outreach and Education
- 6. Reduce Infrastructure Impact
- 7. Map/Study Alluvial Fans
- 8. Minimize Stormwater Impacts

- ❖ Safer communities
- Saving \$\$\$ when floods strike
- Avoid duplication of efforts
- Synergy from all staff gathering and working together to solve problems.
- Since floods don't honor jurisdictional lines, why should flood hazard planning?
- Lower Flood Insurance Premiums for Community Rating System (CRS) communities







## **Questions?**