
Nevada Division of Water Resources Floodplain Management Program





SPANT OFFICE OFFICE OF THE STATE OF THE STAT

Virtual Outreach


Virtual Classroom Education for

Flood Fighter:
Nevada
&
Six Story Maps



Story Maps for Each Major River in Nevada:


Truckee River
Carson River
Walker River
Humboldt River
Virgin River
Muddy River



Flood Fighter:
Nevada Curriculum
based Materials and
Android/iOS
Platform

Quarterly In-Person Outreach







Comprehensive High Water Mark Campaign









Photo 12 — Measurement of highwater mark on tree in Wingfield Park just west of Arlington Avenue

Nevada Watershed University



Nevada



What topics were covered in 2022?

- Atmospheric Rivers vs. Monsoon Cycles
- Floodplain Management Case Studies: Northern and Southern Nevada
- Arid Regions Flood After Fire
- Risk Rating 2.0
- Community Rating System

Thank You!





Contact

Erin Warnock, State Floodplain Manager

NDWR, Floodplain Management

Program

Phone: 775-684-2890

Email: ewarnock@water.nv.gov

Sarah Fichtner, Floodplain Mapping Coordinator

NDWR, Floodplain

Management Program

Phone: 775-684-2886

Email: sfichtner@water.nv.gov

f @NevadaFloods